Welcome

North I-25 Record of Decision 2

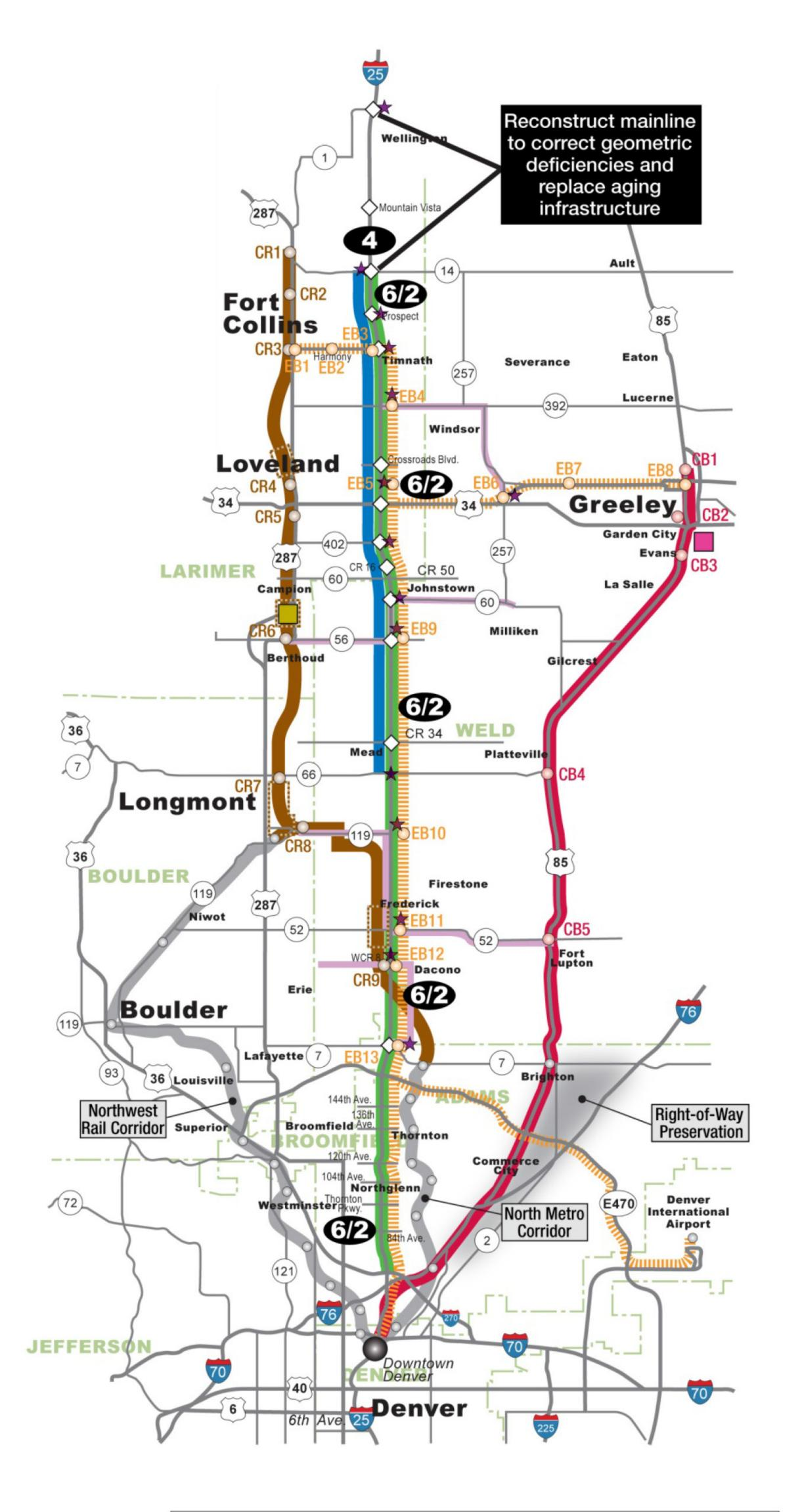
Today's meeting serves three purposes:

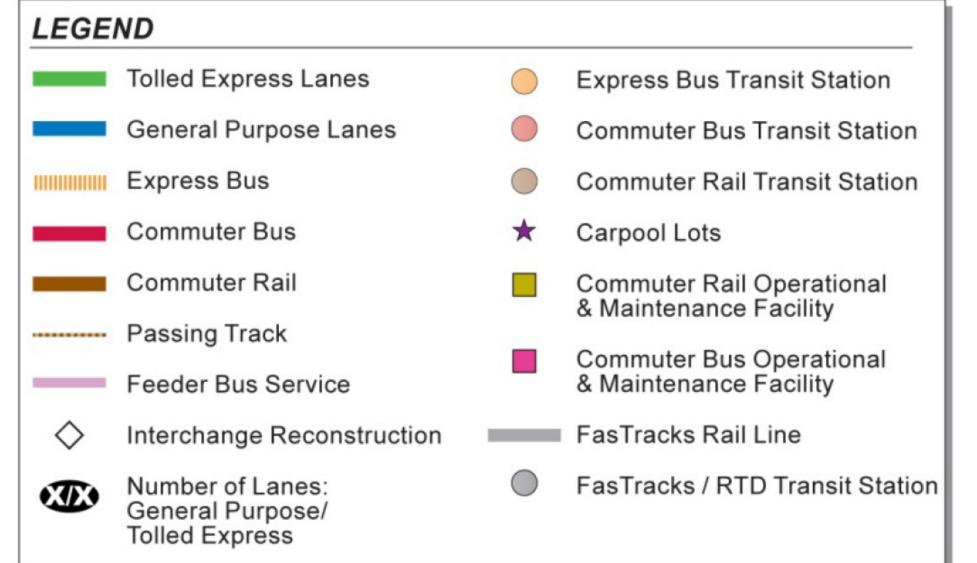
- Describe North I-25 Final Environmental Impact Statement (EIS) project background
- Provide an update on design and construction activities along the North I-25 corridor covered under the 2011 Record of Decision (ROD)
- Describe the activities covered by the ROD 2

Project History

2003-2011

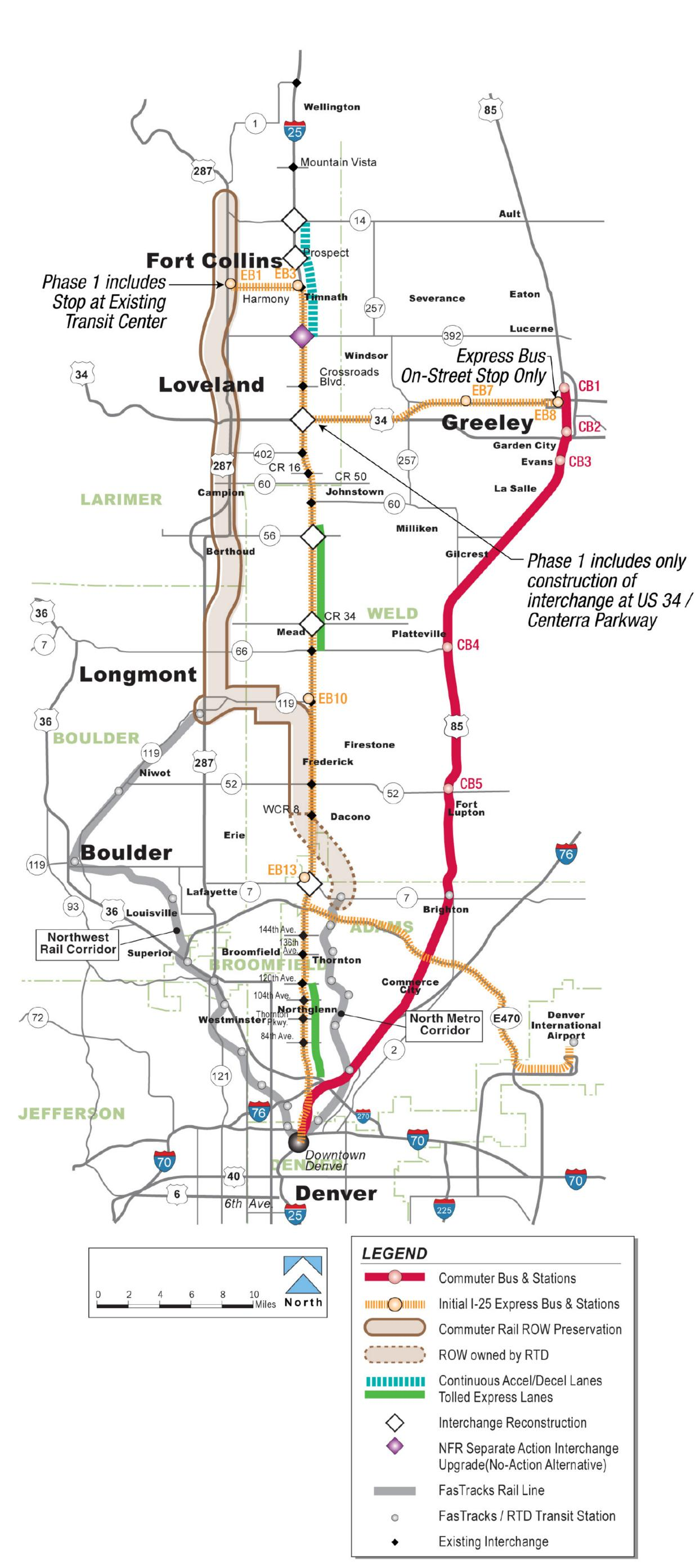
North I-25 Final EIS Preferred Alternative for Entire Corridor





2011

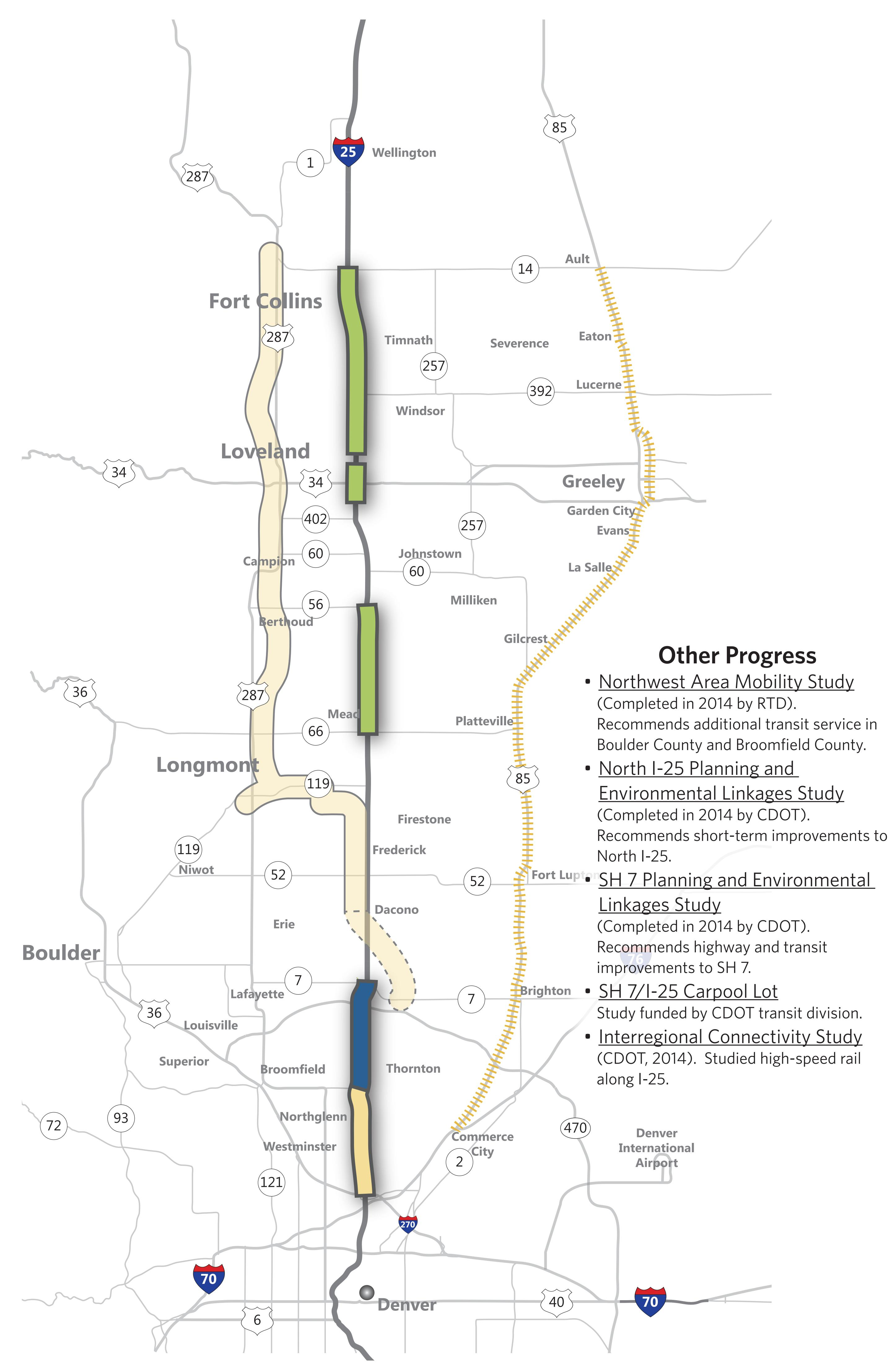
Record of Decision for Initial Funded Project Implementation

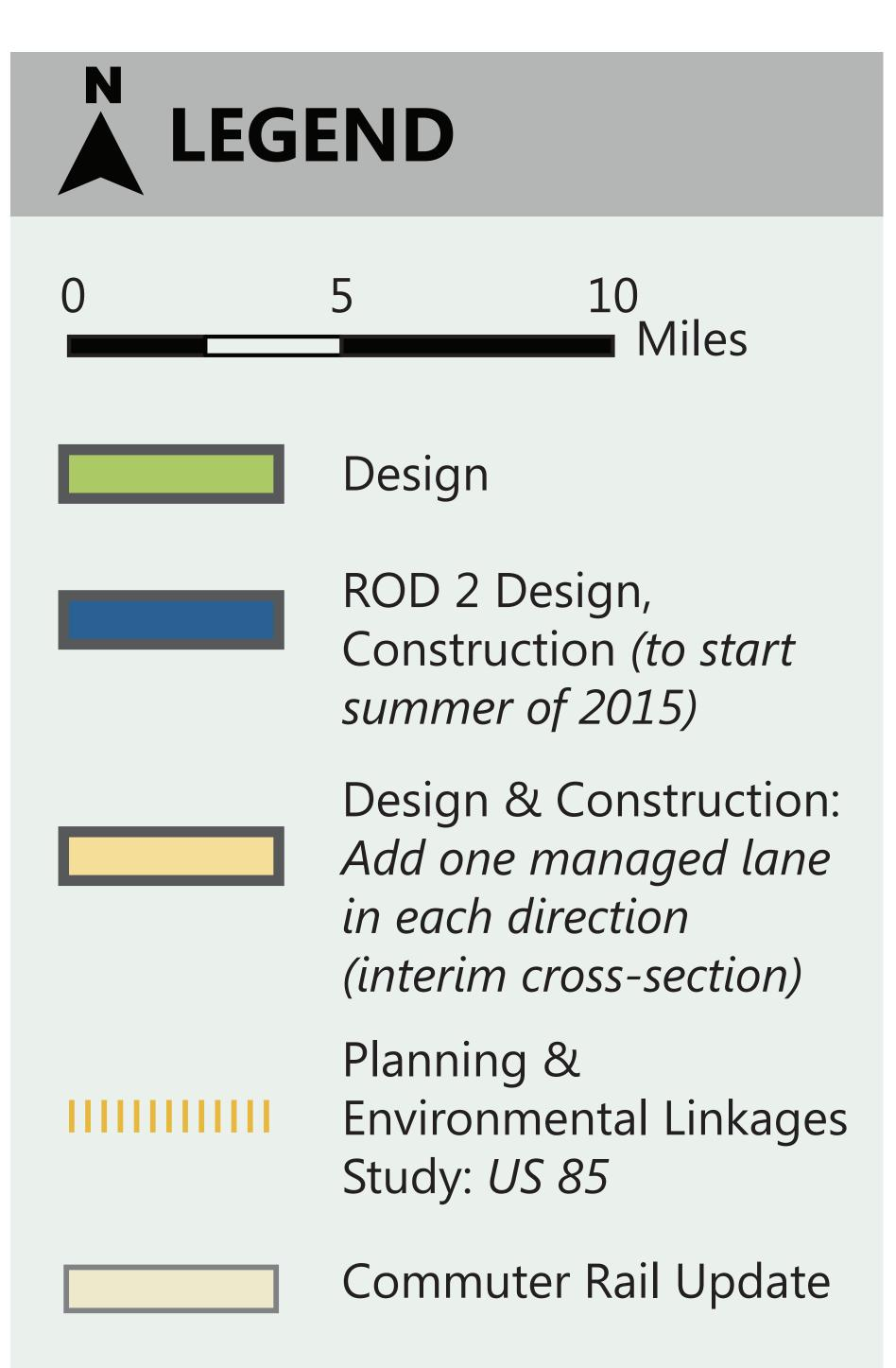




Progress on Corridor Since 2011 Record of Decision

North 1-25 Record of Decision 2





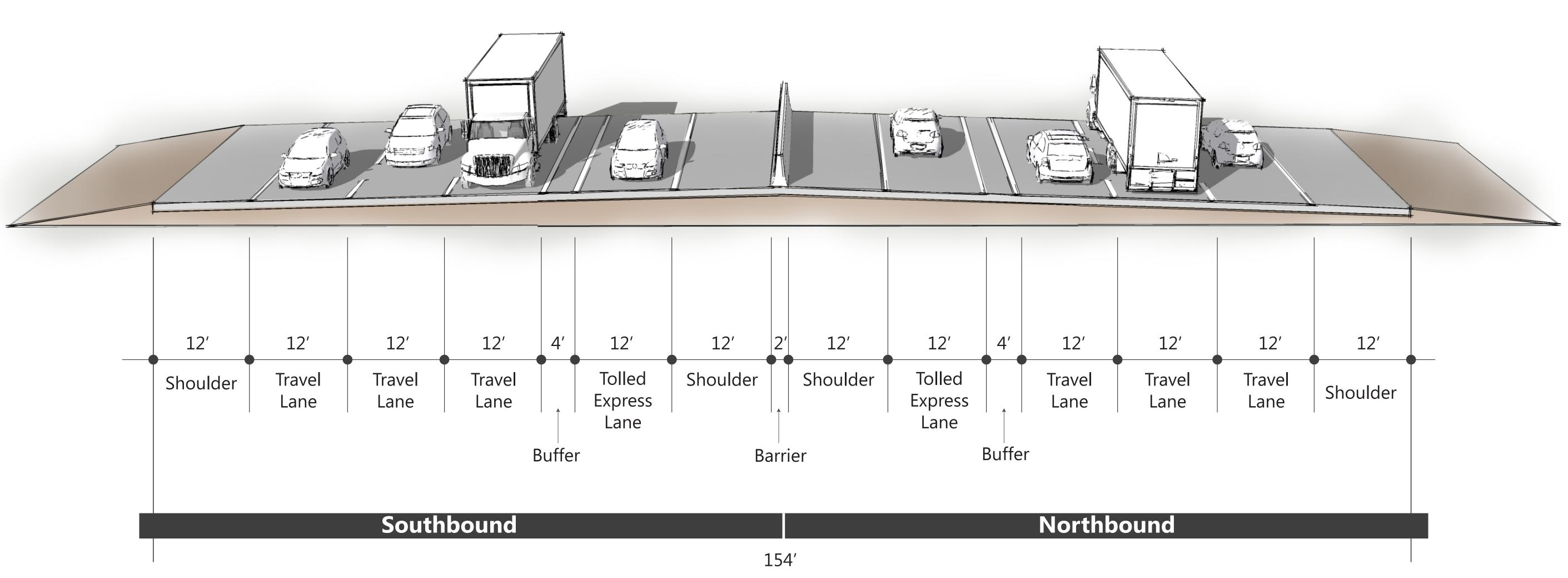


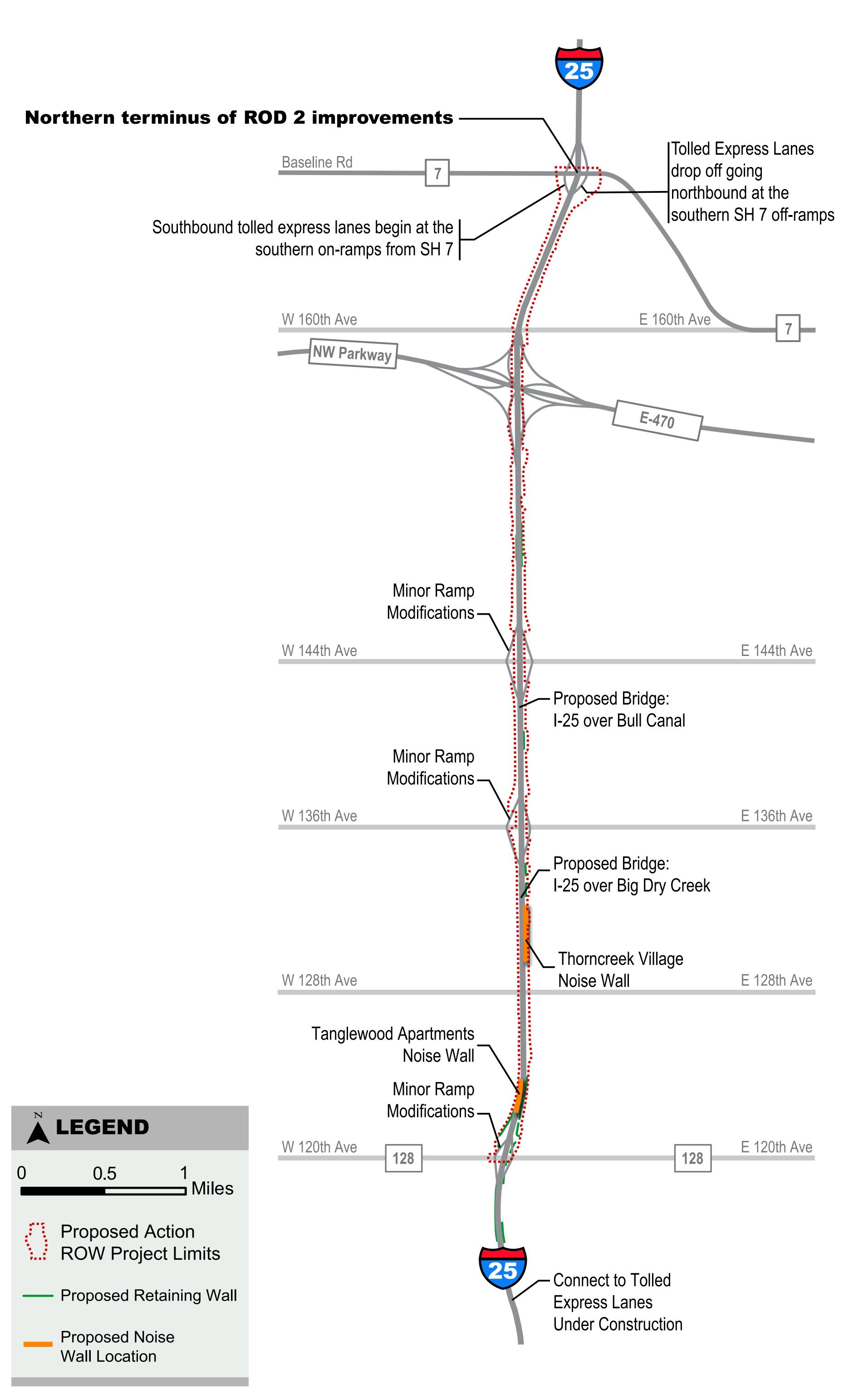


North I-25 ROD 2 Proposed Action

North 1-25 Record of Decision 2

- Funded by Responsible Acceleration of Maintenance and Partnership (RAMP) funds.
- Not included in first ROD
- Includes a tolled express (managed) lane (one each direction) from 120th to SH 7. The tolled express or managed lane is free to buses, carpools, and vanpools with at least 3 passengers. All other vehicles pay a toll.
- Replaces or rehabilitates bridges,
- Adds retaining walls, and
- Adds two noise walls.









North I-25 ROD 2 Impacts & Mitigation

North 1-25 Record of Decision 2

• Land Use: New commercial development.

• Transportation: Managed lane will be faster and more reliable than general purpose lanes. Safety will improve. Carpools or vanpools with 3 or more passengers can ride for

free.

 Air Quality: Will be studying air quality changes based on year 2040 traffic volume.

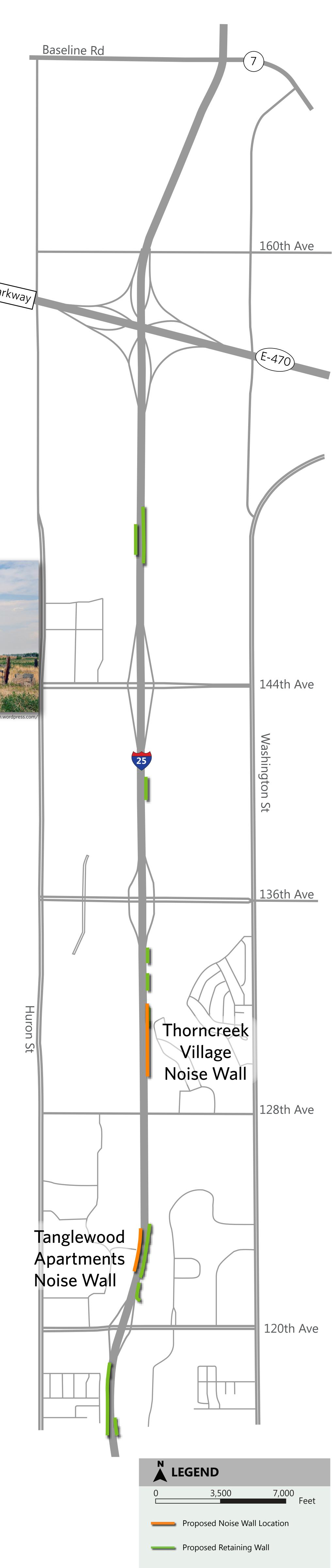
 Noise: Noise walls will be included adjacent to Tanglewood Apartments and Thorncreek Village.

 Wetlands: Wetland mitigation project is being built at St. Vrain State Park.

• **Historic:** One additional property (Fonay Barn) is eligible for listing on the National Register of Historic Places.

- Visual: New noise walls will affect views.
- Floodplains: Seven floodplains cross I-25. New structures under I-25 will carry 100-year flood.







Status of Transit Improvements

North 1-25 Record of Decision 2

 Express bus service from Fort Collins to Denver

Stops at Harmony
 Road/I-25, US 34/
 I-25, and Denver Union
 Station

Five round trips per weekday

Service begins in early
 2015



Commuter Rail Update

Express Bus Station

Purpose of the "Update"

- Advance development of an integrated inter-regional transit system envisioned in the North I-25 EIS.
- Focus on recommended elements of commuter rail.
- Synthesize recommendations of recent studies such as Northwest Area Mobility Study, North Metro EIS, Interregional Connectivity Study, and others.
- Refresh information parallel to I-25 planning and prior to the State Rail Plan Update of 2016-2017.
- Not changing the preferred alternative.



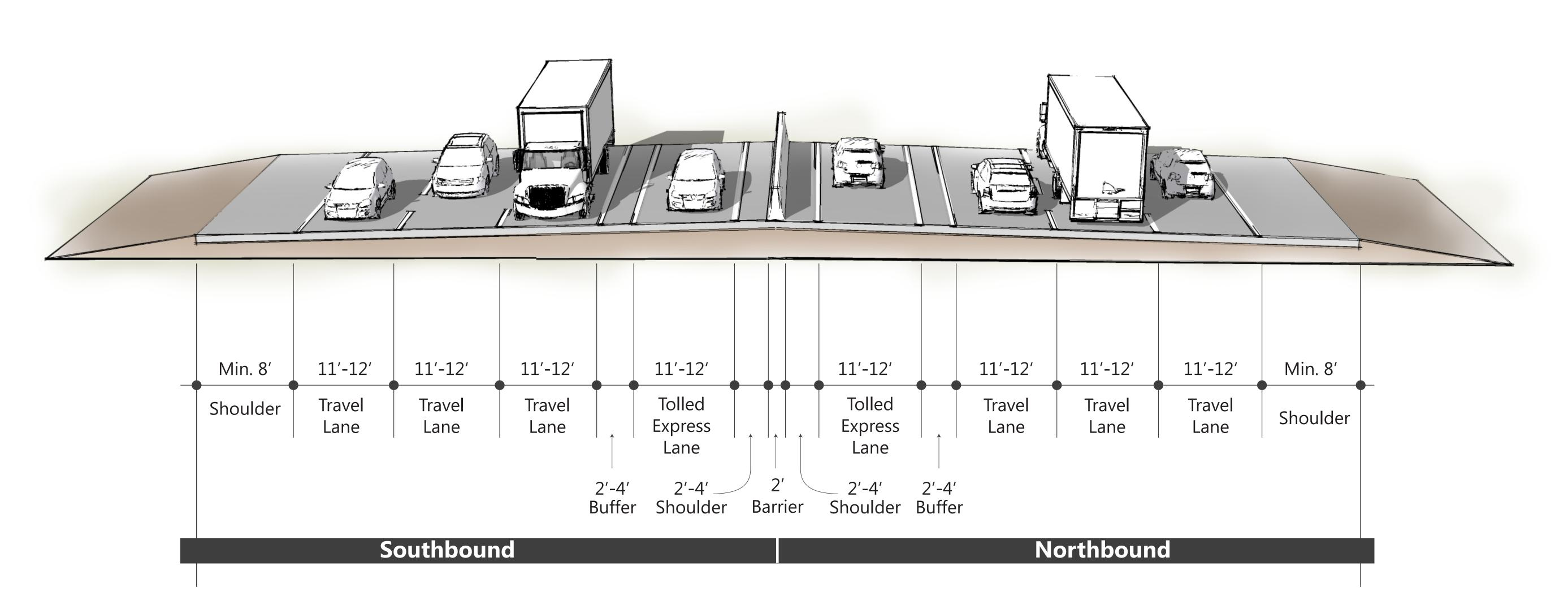


Other North I-25 Improvements

North I-25 Record of Decision 2

Under Construction: US 36 to South of 120th Avenue

- Adding one managed lane in each direction (interim cross-section)
- Construction began October, 2013
- Scheduled completion December, 2015



Under Design

- SH 66 to SH 56: Adding one managed lane in each direction.
- US 34/I-25 interchange.
- Crossroads Blvd. to SH 14: Adding one managed lane in each direction.

Under Design: (Interim Improvements)

 See information on separate boards at this open house.





Questions or Comments?

North I-25 Record of Decision 2

- Fill out a comment form and put it in the comment box at the meeting tonight
- Talk to a project team member at the meeting



- Check the North I-25 website: http://www.coloradodot.info/projects/north-i-25-eis
- Sign up for email updates with:

Jared Fiel

CDOT Region 4 Communications Manager jared.fiel@state.co.us or 970.350.2217

Contact one of the people listed below:

Jennifer Gorek

jennifer.gorek@state.co.us 970.350.2264

Myron Hora

myron.hora@state.co.us 970.350.2263





